GeoData for Jira ••••

ATLASSIAN Community

Berlin - Brandenburg presentation 3. May 2021 19:00 - 3. May 2021 21:00 (CEST)



Ivan Lobotka

Sales & Business consulting at EEA









GeoData for Jira •••••











GeoData for Jira •••• The **best** visual overview of your tasks F) 0 **Overview** Visualization Planning

X



GeoData for Jira ••••

Customers who use our GeoData for Jira application



District of Bratislava-Nové Mesto - The Participatory Budget Office registers, handles suggestions from citizens in Jira and publishes oficial statements.



Professional company specializing in fire protection - Map of customer's installed

measuring and fire extinguishing equipment.



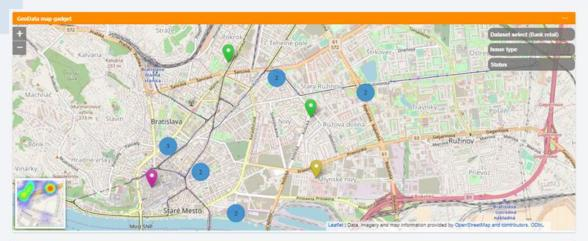
Construction company – The aim was to have an overview of the constructions on which Baumit can supply material through architects, processors, investors and thus streamline the work of the sales team.



GeoData for Jira How it looks in real Jira



X



T	Key	Summary	Cash machines	Route planner
*	BANK-233	Planned maintenance - Bratislava shopping centres	ATM - OC Galéria - Mall Center ATM - Aupark - Cinema A Aupark - Center Mall - NAY entrance ATM - OD Saratov - Mall Center ATM - Bory Mall - Mall Center ATM - Eurovea - Main entrance - Mall Center ATM - Eurovea - Main entrance - Mall Center	Google route
*	BANK-232	Planned maintenance	ATM - BA Mikuláša Schneidera-Timavského ③ ATM - BA Muchovo nám. ③ ATM - BA Romanova ③ ATM - BA Ventúrska ③ ATM - ROSUM ③ ATM - BA Pekná cesta	Google

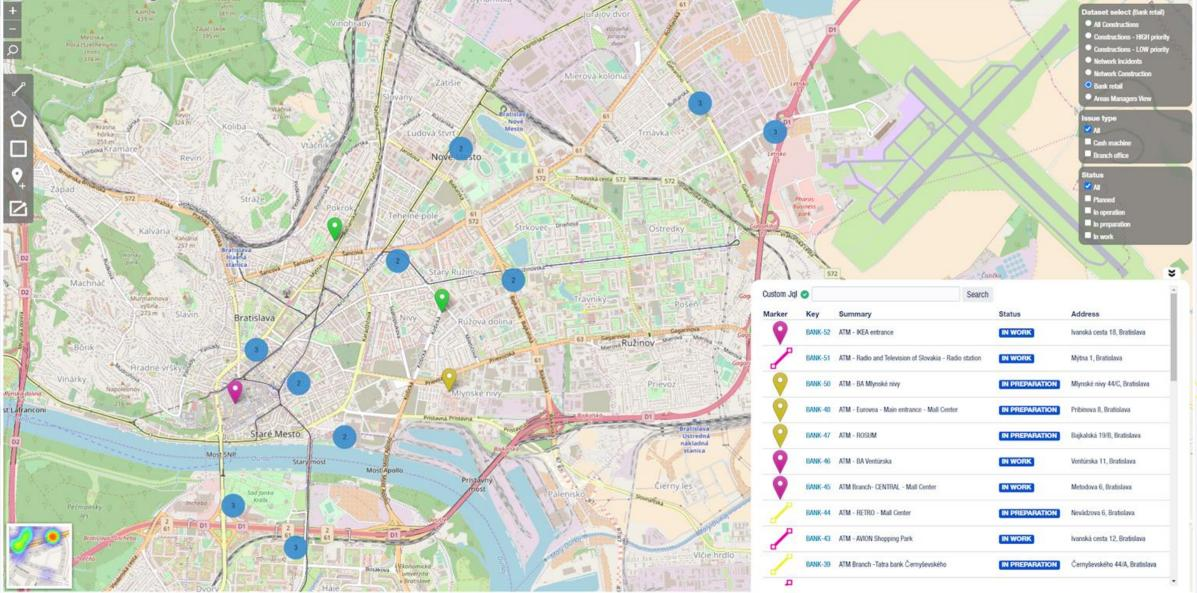
r	Key	Status	Summary	Address	Branch office
\$	BANK-52	IN WORK	ATM - IKEA entrance	Ivanská cesta 18, Bratislava	Branch - Aupark - Mall Center
\$	BANK-51	IN WORK	ATM - Radio and Television of Slovakia - Radio station	Mytna 1, Bratislava	Branch - BA Kaštielska
5	BANK-50	IN PREPARATION	ATM - BA Mlynské nivy	Mlynské nivy 44/C, Bratislava	🔝 Branch - Eurovea - Mall Center
\$	BANK-49	IN WORK	ATM - BA Pekná cesta	Pekná cesta 3, Bratislava	Branch - BA Račianske mýto
5	BANK-48	IN PREPARATION	ATM - Eurovea - Main entrance - Mall Center	Pribinova 8, Bratislava	💹 Branch - Eurovea - Mall Center
5	BANK-47	IN PREPARATION	ATM - ROSUM	Bajkalská 19/B, Bratislava	Branch - Rosum
\$	BANK-46	IN WORK	ATM - BA Ventúrska	Ventúrska 11, Bratislava	🔝 Branch - BA Račianske mýto
\$	BANK-45	IN WORK	ATM Branch- CENTRAL - Mall Center	Metodova 6, Bratislava	Branch - CENTRAL - Mall Center
\$	BANK-44	IN PREPARATION	ATM - RETRO - Mail Center	Nevădzova 6, Bratislava	Branch - ARAL
5	BANK-43	IN WORK	ATM - AVION Shopping Park	Ivanská cesta 12, Bratislava	Branch - AVION Shopping Bratislava - Mall Center

r	Key	Status	Summary	Address
8	BANK-22	IN OPERATION	Branch - BA Kazanská	Kazanská 48. Bratislava
Ē.	BANK-21	IN OPERATION	Branch - BA Galvaniho	Galvaniho 2/B, Bratislava
	BANK-20	IN OPERATION	Branch - VIVO! - Mall Center	Vajnorská 100/A, Bratislava
8	BANK-19	PLANNED	Branch - Aupark - Mall Center	Einsteinova 18, Bratislava
8	BANK-18	PLANNED	Branch - CENTRAL - Mail Center	Metodova 6, Bratislava
	BANK-17	PLANNED	Branch - Riviéra	Karloveská 1, Bratislava
	BANK-16	PLANNED	Branch - Bory Mall - Mall Center	Lamač 6780, Bratislava
	BANK-15	IN OPERATION	Branch - BA Kaštieľska	Kaštieľska 1/A, Bratislava
	BANK-14	IN OPERATION	Branch - TatraCity - Business Center	Černyševského 44/A, Bratislava
	BANK-13	PLANNED	Branch - AVION Shopping Bratislava - Mall Center	Ivanská cesta 12

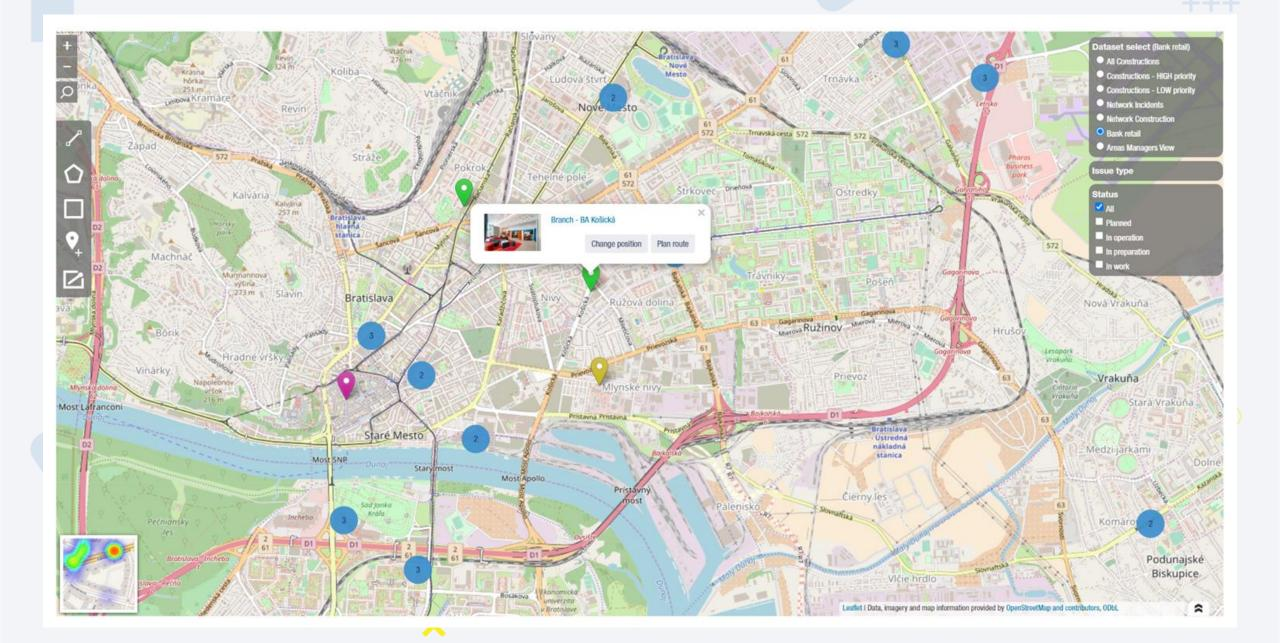
Pie Chart: All cash machines

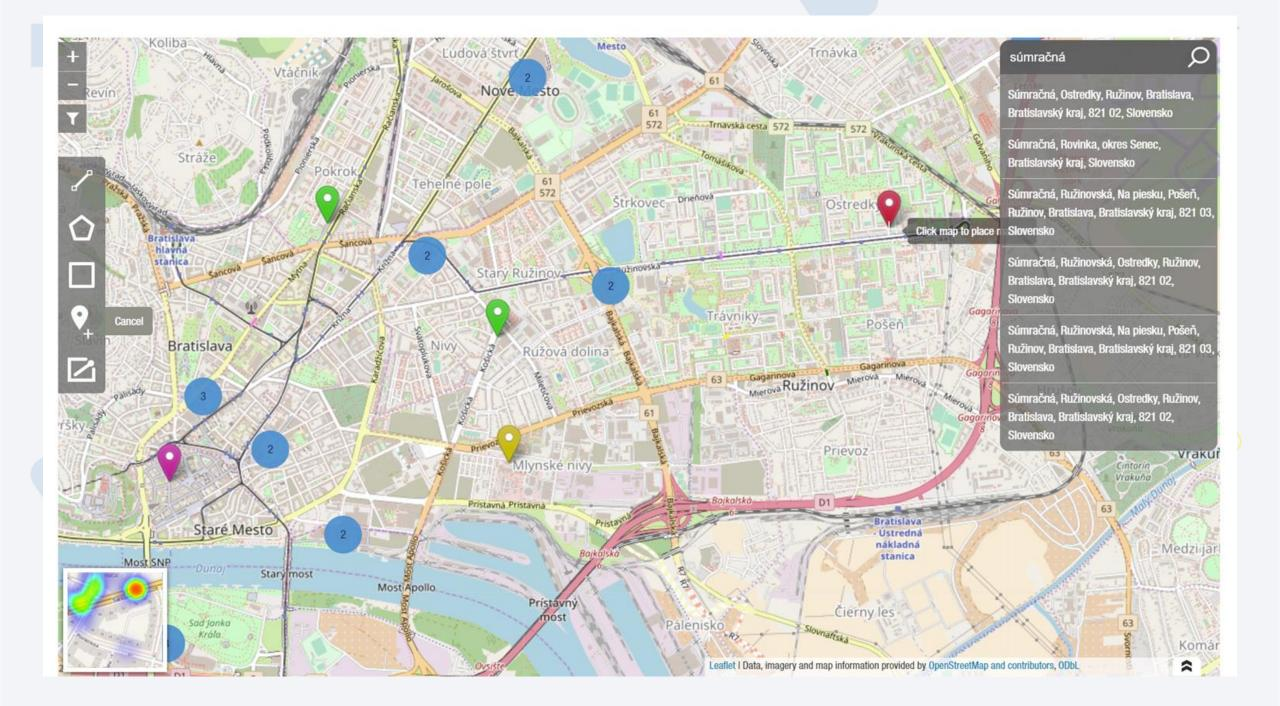


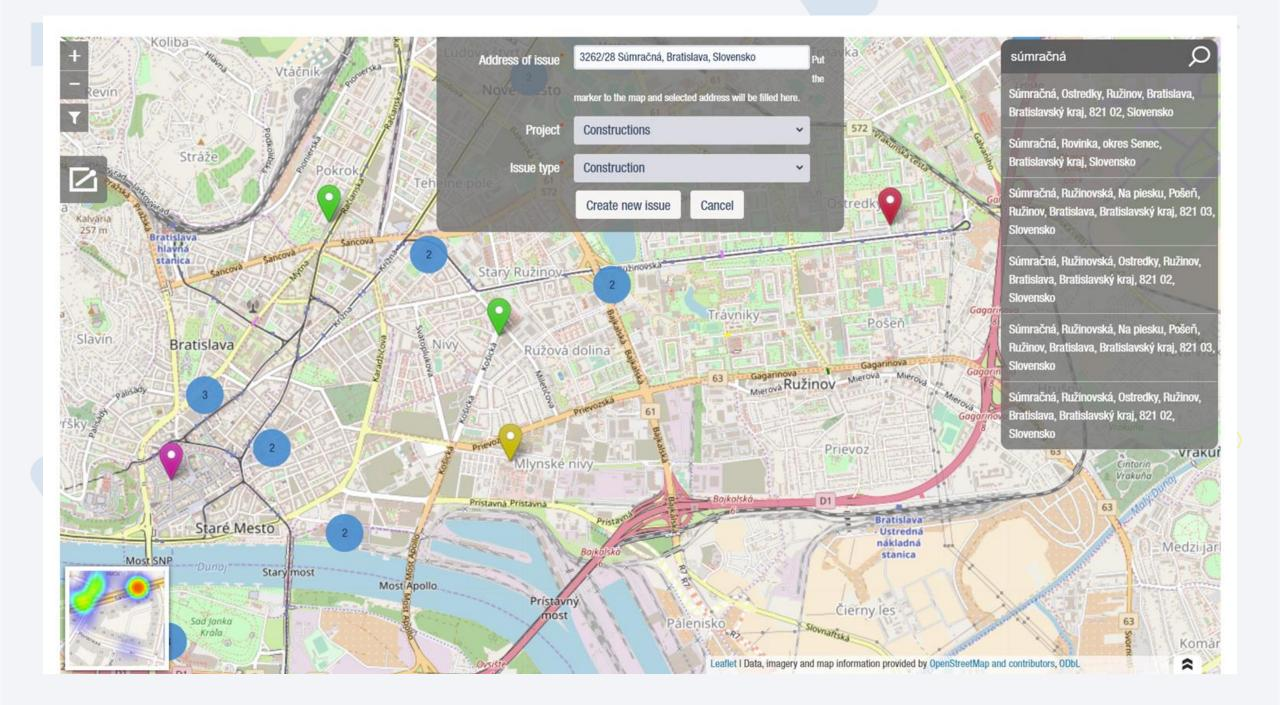
+++



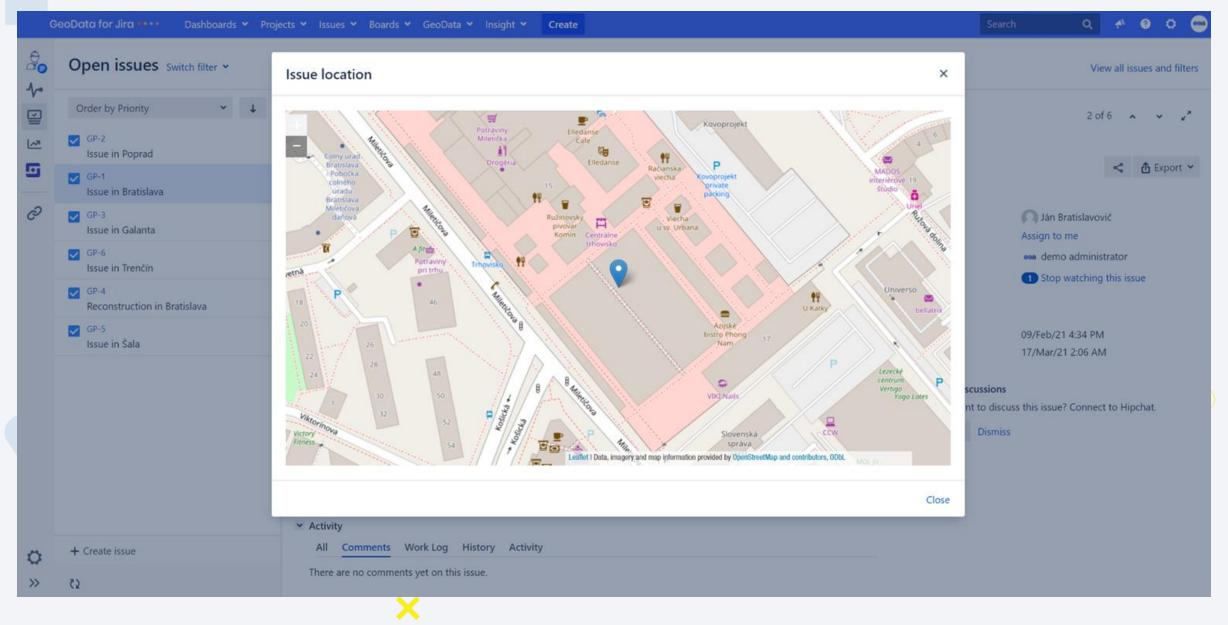
X





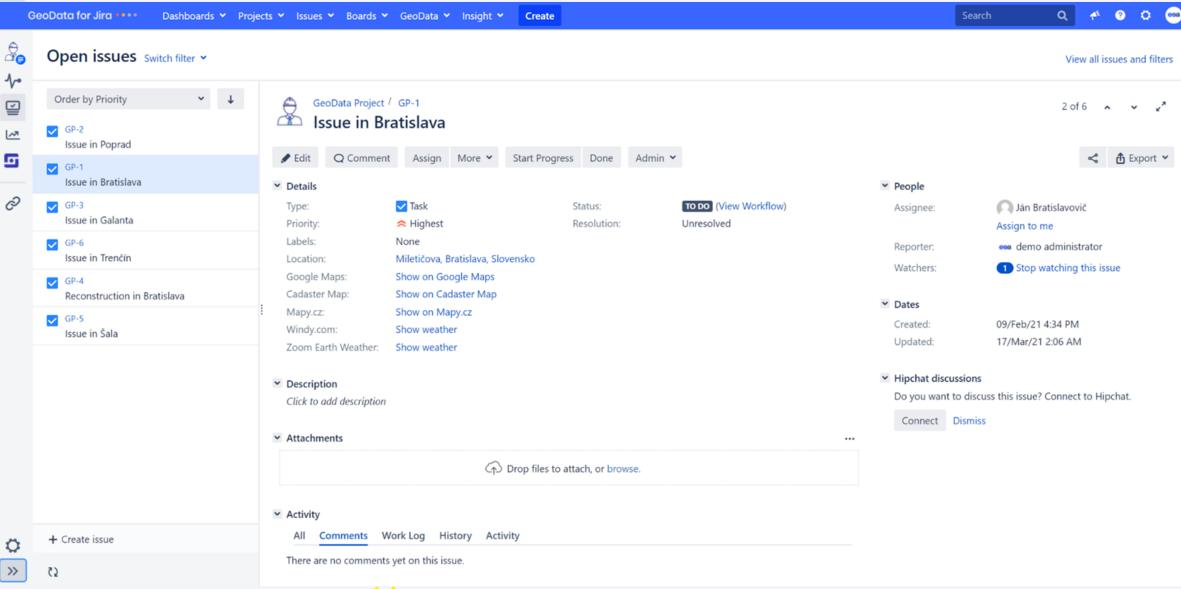


+++

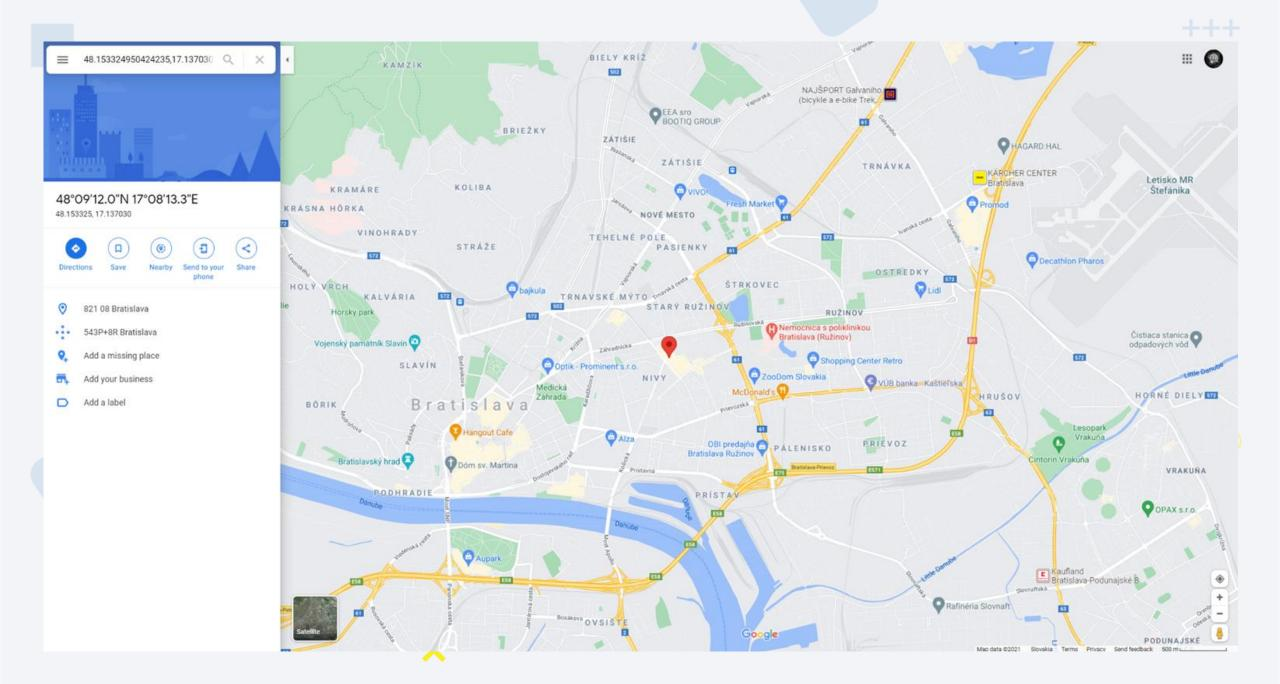


GeoData for Jira ••••

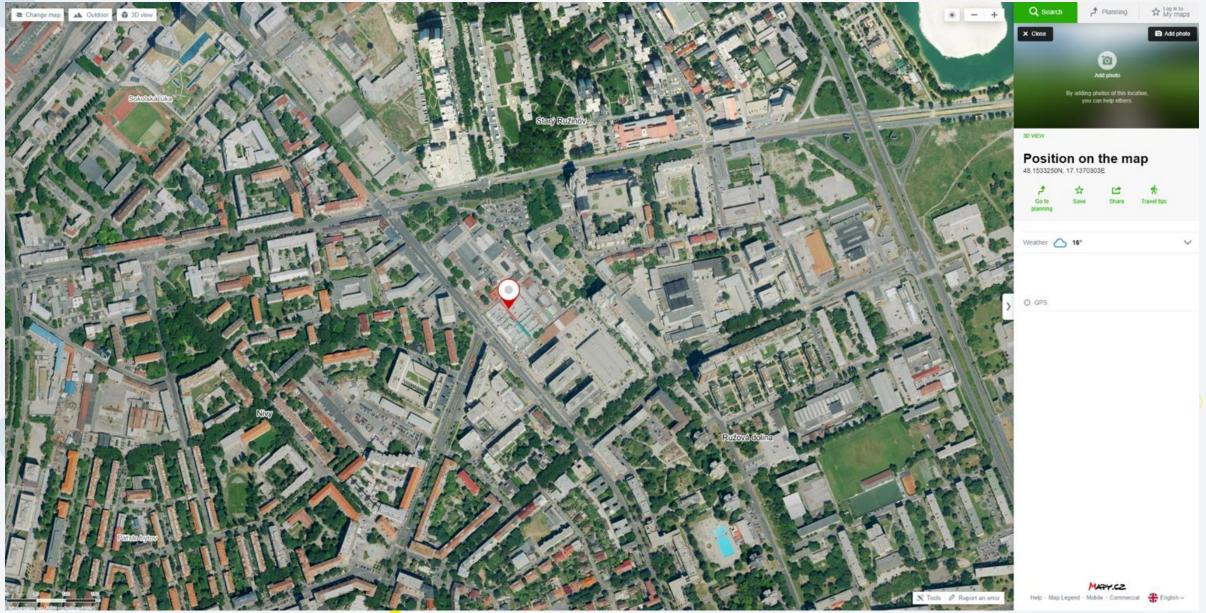
Many ways to **expand** the overview of your tasks

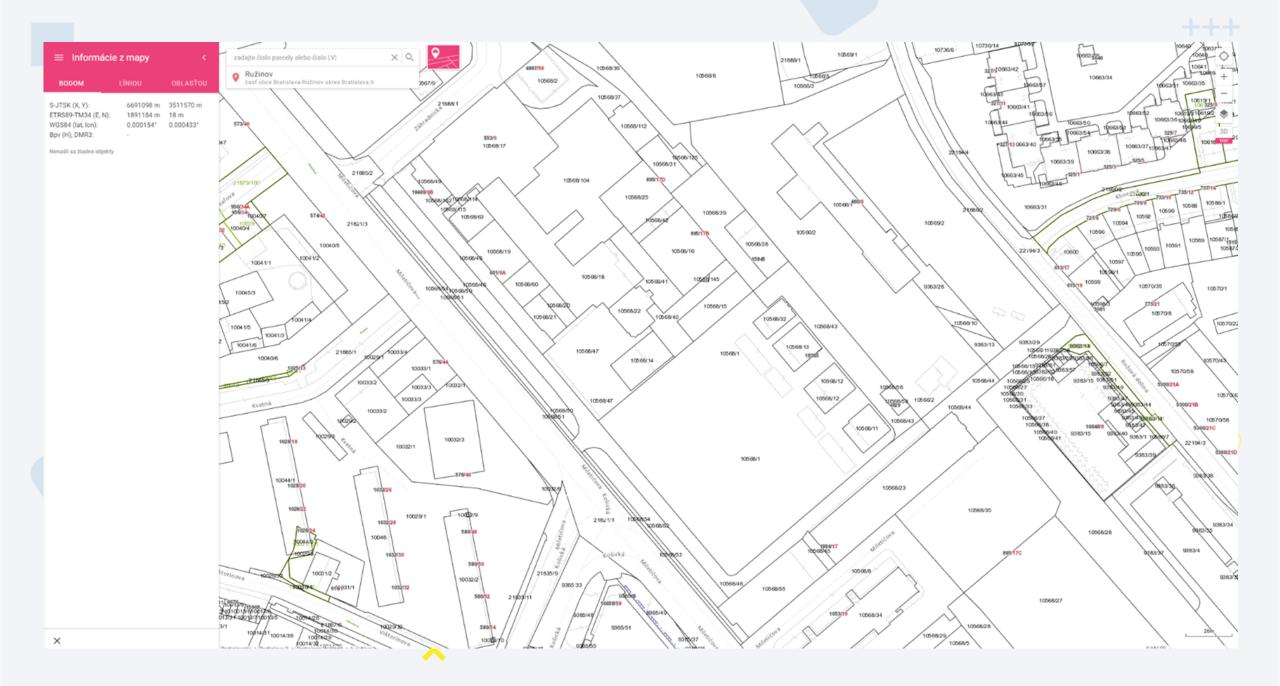


X

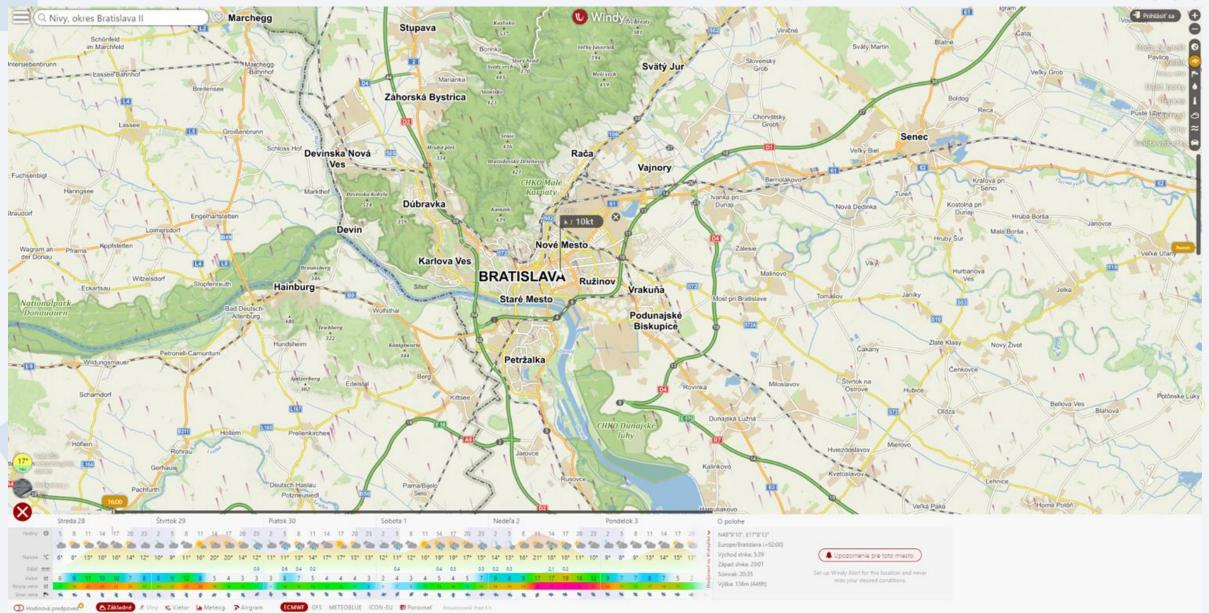


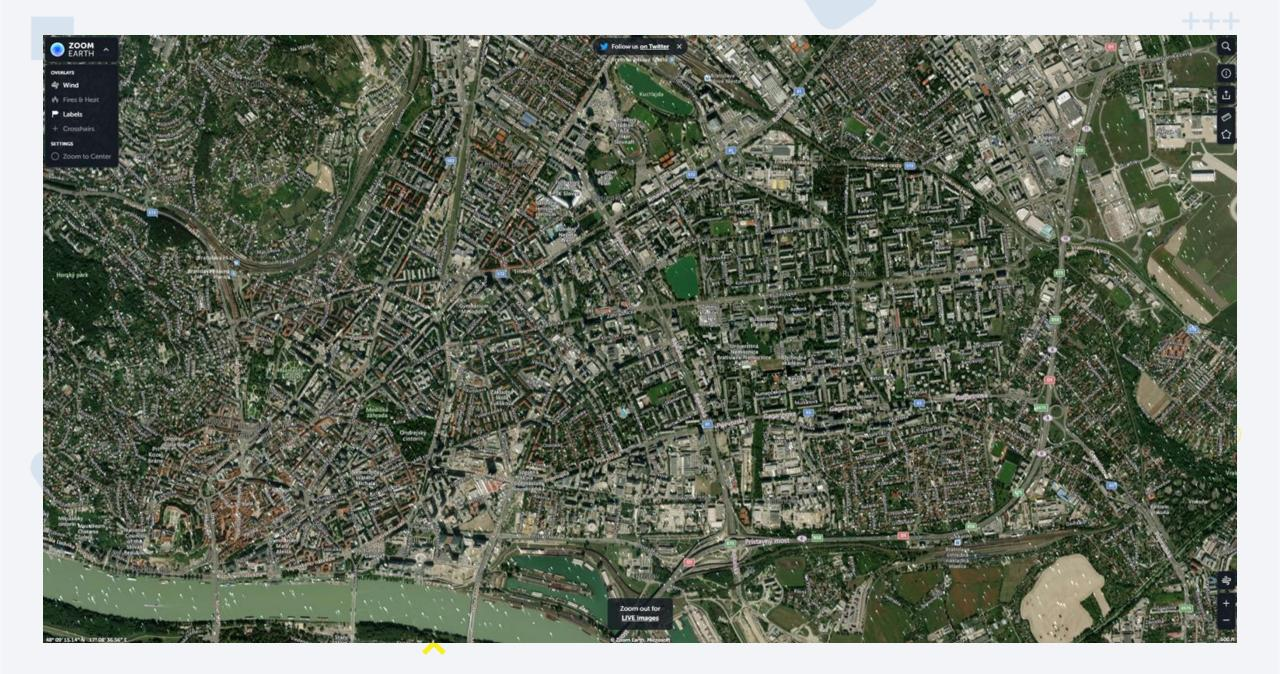


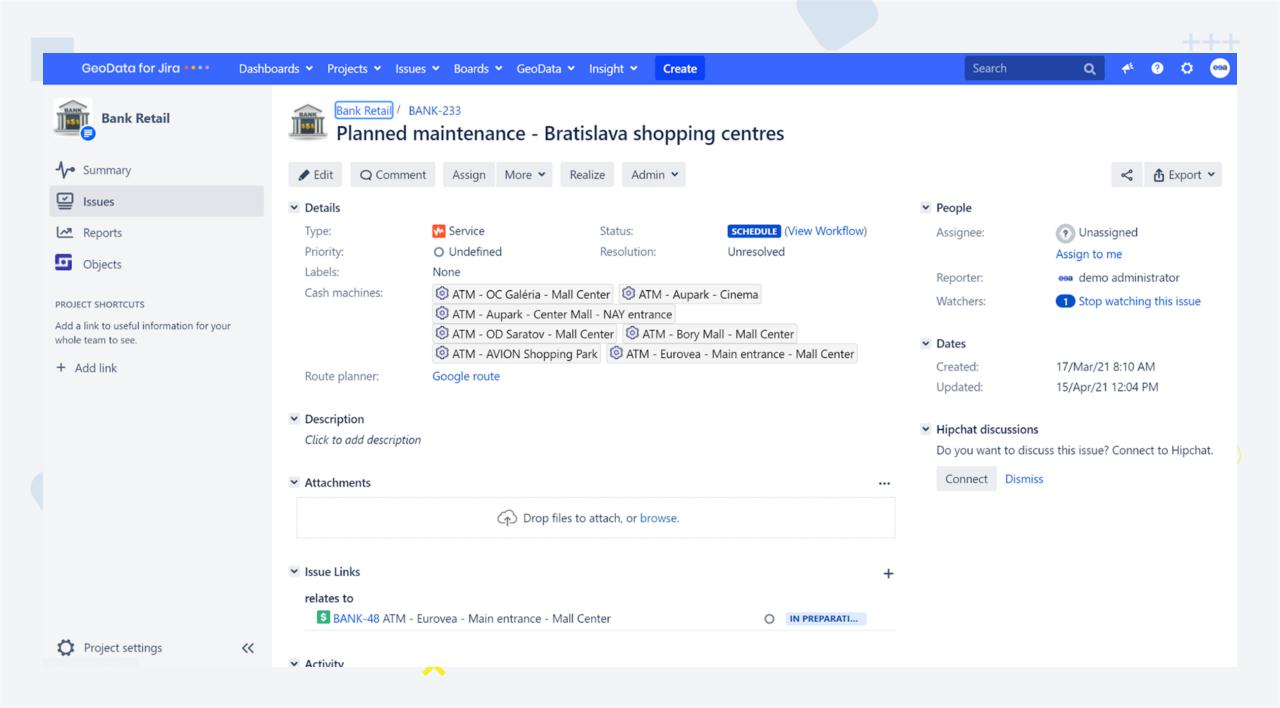


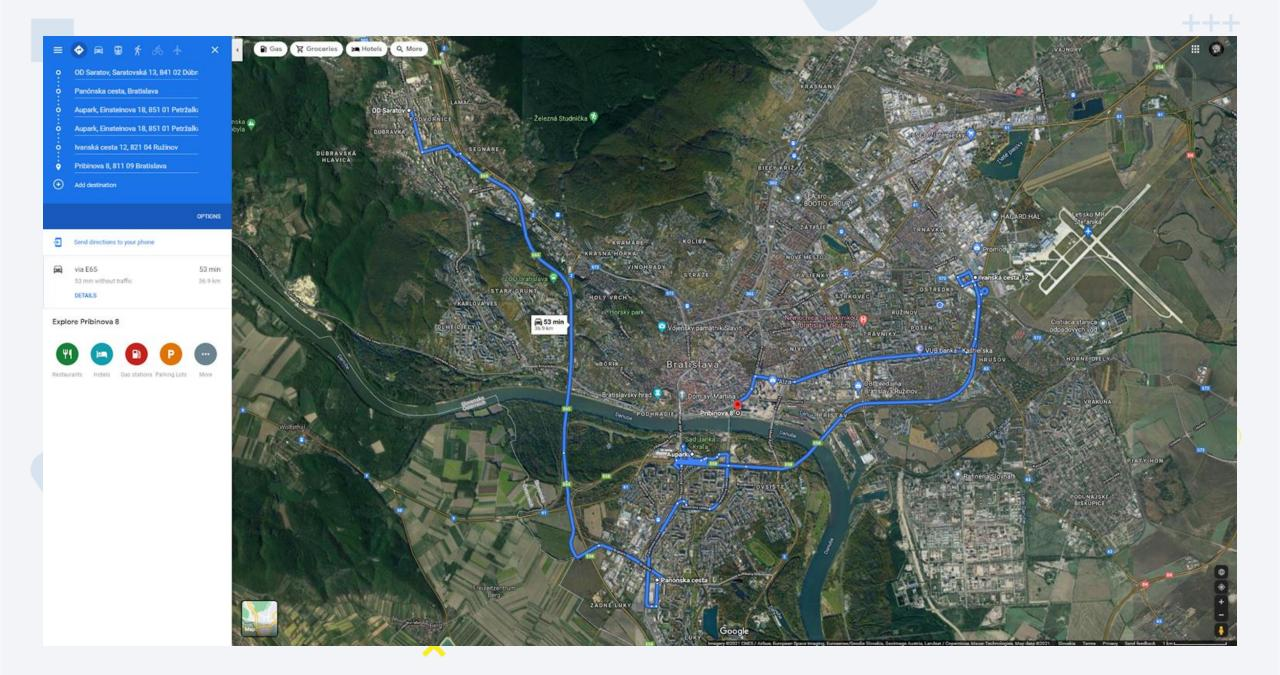


++++









GeoData for Jira In the configuration, you have room to determine exactly what you **need**

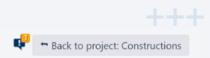


GeoData for Jira ••••• Data Sets





Administration Q Search Jira admin



Applications Projects Issues	Manage apps User management Latest up	grade report System	Configuration Manager			
ATLASSIAN MARKETPLACE Find new apps	Data sets			+	Create new	
Manage apps	ই2 All Constructions	Bank retail ~ Data source	S Ma	p view Set default	🖋 Edit	👕 Delete
GEODATA GeoData configuration	Constructions - HIGH priority	JQL filter	All Bank offices and cach machines			
GeoData datasets	Constructions - LOW priority		Edit filter permissions			
GeoData areas	Network Incidents					
Map View	Network Construction	✓ Fields				
indp field	Bank retail	Dataset fields	Address			
INSIGHT Insight Configuration	Areas Managers View		Summary			
Indexing Insight						
Insight Script Console		 Categories 				
Insight reports		Categories	lssue type Status			
Mindville Analytics		Values	Issue type Cash machine Branch office			
SCRIPTRUNNER			Status			
Browse			Planned In operation In preparation			
Console						
Built-in Scripts						
Jobs		 Color scheme 				
Listeners		Path	fields.status.id			
Fields		Color mapping	10600 orange 10601 green			
Behaviours			10602 yellow			
Workflows			10603 violet			
Fragments						

~

GeoData for Jira ••••• Custom fields

×

+++

Administration	Q Search Jira admin		dan Castanatian	lanaari		¢9 -	Back to project: Constructions
SSUE TYPES SSUE TYPES	s Manage apps User manager	Select a Field Type		Q Geol	Data		Add custom field
ssue type schemes iub-tasks	Add extra fields to your issumanage your existing custor	Standard Advanced	No field preview	GeoData Insight Link Custom field The custom field reads value of Insight object custom field(s) and shows link with predefined		configure how they're displayed	o your users. Here you can
vorkflows Vorkflows Vorkflow schemes	Name Address (10401)		No field preview	GeoData Location GeoData Location custom field		Screens 7 screens	Actions
CREENS	Approvals (10200) LOCK Provides search options for Jira		No field preview	GeoData Location Link Custom field The custom field reads value of GeoData Loca shows link with predefined pattern.	tion custom field and	0 screens	0 ×
creen schemes ssue type screen schemes	Approvers (10601) Contains users needed for appr Branch office (10809)		No field preview	GeoData Slovak Cadaster Custom field The custom field reads value of GeoData Loca shows link to the Slovak cadaster website.		0 screens 4 screens	0 ×
ELDS ustom fields ield configurations	Cadaster Map (10804) Cash machine (10810)					3 screens	0 ×
ield configuration schemes	Cash machines (10817)	S Find more custom fields			Next Cancel	1 screen	0 ×
Priorities Priority schemes	Connected items (10602) Construction (10400)			Insight Object/s	Global (all projects) Global (all projects)	1 screen	0 ×
SUE FEATURES	Construction (10400)	307)		Select List (single choice)	Global (all projects)	3 screens	0 * 0 *
ssue linking	Construction end (10303)			Date Picker	Global (all projects)	1 screen	0 -

GeoData Location Custom field

Administration Q Search Jira admin

Back to project: Constructions

Applications Projects Issues Manage apps User management Latest upgrade report System Configuration Manager

ISSUE TYPES	Modify configuration scheme context				
Issue types	Configuration contexts enable the custom field for that particular set of issues and each context can have its own configuration set (e.g. different default values, options).				
Issue type schemes	Custom Field Address				
Sub-tasks	Configuration scheme label Default Configuration Scheme for Adresa stavby				
WORKFLOWS	Label for this context				
Workflows	Description Default configuration scheme generated by Jira				
Workflow schemes					
worknow schemes					
SCREENS	Optional description for this context	A			
Screens					
Screen schemes	Choose applicable issue types				
Issue type screen schemes	Please select the applicable issue types. This will enable the custom field for these issues types in the context specified below.				
FIELDS	Issue types 🔁 Any issue type				
Custom fields	✓ Task Sub-task				
Field configurations	Network construction				
Field configuration schemes	Network maintenance Apply for all issues with any selected issue types				
	Apply for all issues with any selected issue types				
PRIORITIES					
Priorities	Choose applicable context				
Priority schemes	Please choose the contexts where this configuration will be applicable. Note that this will apply to only issues with the selected issue type as above.				
ISSUE FEATURES	 Global context. Apply to all issues in Jira. Apply to issues under selected projects 				
Time tracking	Projects Bank Retail				
Issue linking	Constructions GeoData Project				
ISSUE ATTRIBUTES	Network Network Incidents -				
Statuses	Apply for all issues in any selected projects				

GeoData Location Link Custom field

Administration Q Search Jira admin



Applications Projects Issues	Manage apps User management	Latest upgrade report System Configuration Manager
ISSUE TYPES	URL pattern configuration a	iction
Issue types	Set the URL pattern for custom fie	d: Google Maps
Issue type schemes	Link text	Show on Google Maps
Sub-tasks		https://google.com/maps/place/\${latitude},\${longitude}/@\${latitude},\${longitude},15
WORKFLOWS		z
Workflows	L	ink to the external service. Use \${longitude} and \${latitude} variables in your URL pattern.
Workflow schemes	Coordinate system:	EPSG:4326 🗸
SCREENS	Location field:	Location (10800)
Screens	c	ustom field of GeoData Location type which will be used as a source of location (coordinates).
Screen schemes		
Issue type screen schemes		Save URL pattern Cancel
FIELDS		
Custom fields		
Field configurations		

GeoData Insight Link Custom field



Applications Projects Issues Manage apps User management Latest upgrade report System Configuration Manager

ISSUE TYPES	URL pattern configuration action
Issue types	Set the URL pattern for custom field: Route planner
Issue type schemes	Link text Google route
Sub-tasks	
	URL pattern: https://www.google.com/maps/dir/%(objects:\${Address}]/)
WORKFLOWS	Link to the external service. Use %(objects:)) placeholder for object. Replace inner part with any string which may contains any Insight object attributes in form of \$(AttributeName). Any character(s) after the pipe symbol will be inserted between
Workflows	Link to the external service. Use %(objects:,p) pracenoider for object, keprace inner part with any string which may contains any insight object attributes in form of \$(AttributeName). Any character(s) after the pipe symbol will be inserted between pattern for objects if multiple objects will be set in a custom field. E.g., https://www.example.org/%(objects:\${FirstAttribute}, \$(SecondAttribute)-).
Workflow schemes	
SCREENS	Referenced custom fields: Branch office (customfield_10809) Cash machine (customfield_10810)
Screens	Cash machines (customfield_10817)
	Connected items (customfield_10602) Construction (customfield_10400)
Screen schemes	
Issue type screen schemes	Custom fields of Insight type which will be used as a source of objects.
FIELDS	Save URL pattern Cancel
Custom fields	
Field configurations	
Field configuration schemes	
PRIORITIES	
Priorities	
Priority schemes	
ISSUE FEATURES	
Time tracking	
Issue linkina	

+++

GeoData for Jira ••••• Areas & Automation

×

ATLASSIAN MARKETPLACE Find new apps	Areas	+ Create new area
Manage apps GEODATA	ζ <mark>2</mark> Slovensko weight: 1000	Slovensko Pedit area Telete area
GeoData configuration GeoData datasets	Trnavský kraj weight: 900	
GeoData areas	okres Bánovce nad Bebravou weight: 500	Details
Мар View	Prešovský kraj weight: 900	Weight: 1000
Insight Configuration Indexing Insight	okres Banská Štiavnica weight: 500	Mappings
Insight Script Console	okres Banská Bystrica weight: 500	No mappings.
Insight reports Mindville Analytics	Banskobystrický kraj weight: 900	Related areas
SCRIPTRUNNER	Trenčiansky kraj weight: 900	~
Browse Console	Košický kraj weight: 900	Geometry
Built-in Scripts Jobs	Nitriansky kraj weight: 900	{ "type": "Polygon", "coordinates": [[[16.841311, 48.360932], [16.833420, 48.381541], [16.850472, 48.383162], [16.855954, 48.396243], [16.850572, 48.410028], [16.863750, 48.419343], [16.850008, 48.449159], [16.863119, 48.453035], [16.859476,
Listeners Fields	Žilinský kraj weight: 900	48.459367], [16.880601, 48.477399], [16.889987, 48.476360], [16.895645, 48.496473], [16.916857, 48.495347], [16.913914, 48.511954], [16.922150, 48.513430], [16.921267, 48.520117], [16.943554, 48.521706], [16.940435, 48.527232], [16.953612,
Behaviours	okres Bardejov weight: 500	48.542280], [16.935799, 48.570849], [16.933648, 48.601119], [16.969175, 48.644944], [16.967876, 48.668566], [16.997321, 48.691747], [16.997792, 48.708834], [17.012429, 48.718231], [17.043736, 48.764703], [17.089110, 48.786001], [17.105537, 48.806874], [17.111268, 48.831481], [17.154114, 48.844807], [17.201998, 48.878149], [17.277958, 48.860306], [17.306008,
Workflows Fragments	okres Bratislava I weight: 0	48.843589], [17.321665, 48.845298], [17.324750, 48.836248], [17.361321, 48.813516], [17.378461, 48.819187], [17.396854, 48.813324], [17.453191, 48.846744], [17.477487, 48.841325], [17.509805, 48.819600], [17.519061, 48.829299], [17.515962,
JQL Functions REST Endpoints	okres Bratislava II weight: 0	48.817816], [17.528483, 48.812160], [17.553021, 48.819760], [17.548251, 48.827435], [17.554571, 48.831557], [17.588887, 48.825187], [17.601852, 48.840898], [17.620949, 48.842023], [17.632981, 48.854890], [17.703336, 48.860022], [17.782665,
Resources Mail Handler	okres Bratislava III weight: 0	48.916690], [17.781318, 48.925275], [17.885311, 48.927677], [17.903038, 48.964181], [17.903066, 48.982620], [17.914474, 48.996422], [17.913837, 49.010906], [17.924300, 49.019966], [17.990900, 49.028494], [18.024472, 49.021230], [18.057123, 49.028505 1. [18.095471. 49.059243 1. [18.091650. 49.067435 1. [18.115548. 49.090081 1. [18.110270. 49.113551 1. [18.122208.

GeoData for Jira •••• CLOUD

X

Under development – **COMING SOON**

GeoData for Jira Time for Questions & Answers

if you can't think of anything right now do not hesitate to contact us with any question



<- Click here



THANK YOU

Atlassian Marketplace : https://tinyurl.com/svz8kafu

Demo Server

https://geodata.eea.sk

User : demo-user **Password** : demo-user

Documentation

https://eeask.atlassian.net/wiki/spac es/GFJ/overview Blog about GeoData for Jira https://www.eea.sk/en/proj ects/app-geodata-forjira/







